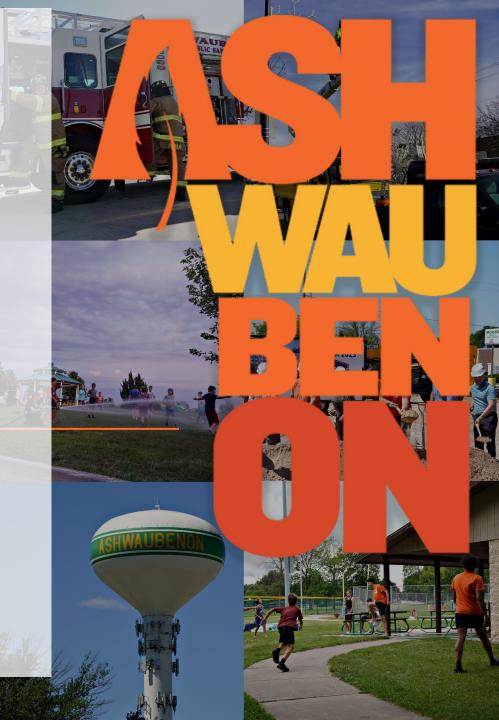




Public Informational Meeting 1997

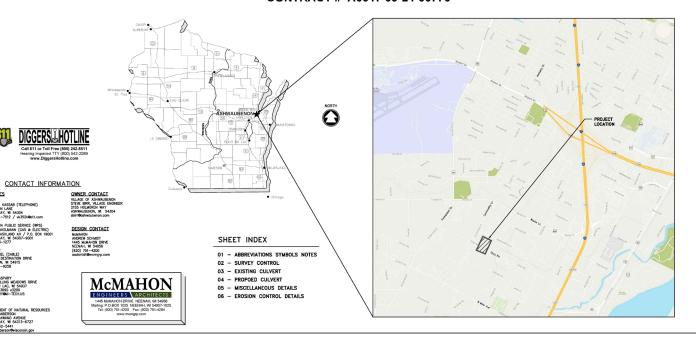
- -Brief Presentation of Project (10-15 Minutes)
- -Question & Answers (20-30 Minutes)
- -Individual Site-Specific Questions
 - -Matt Smith
 - -msmith@ashwaubenon.gov
 - -920-593-4503
 - -Steve Birr
 - -sbirr@ashwaubenon.gov
 - -920-593-4500



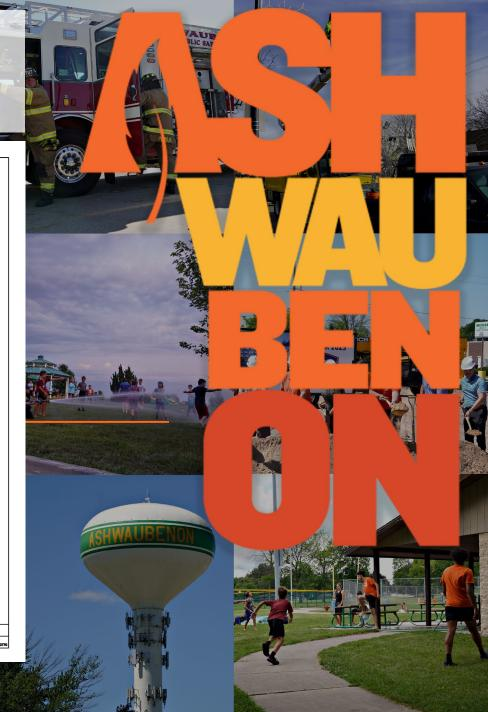
Project Area

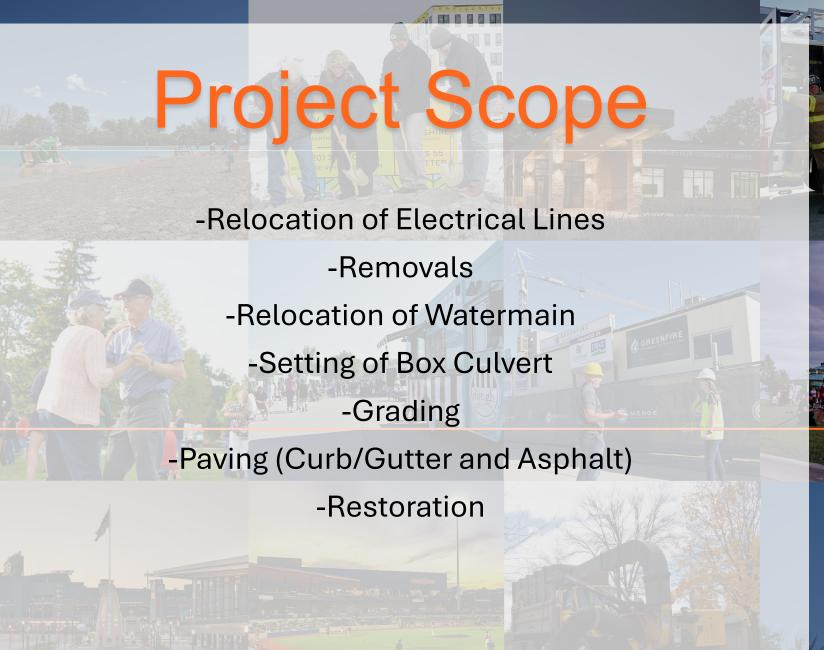
GLORY ROAD CULVERT REPLACEMENT VILLAGE OF ASHWAUBENON

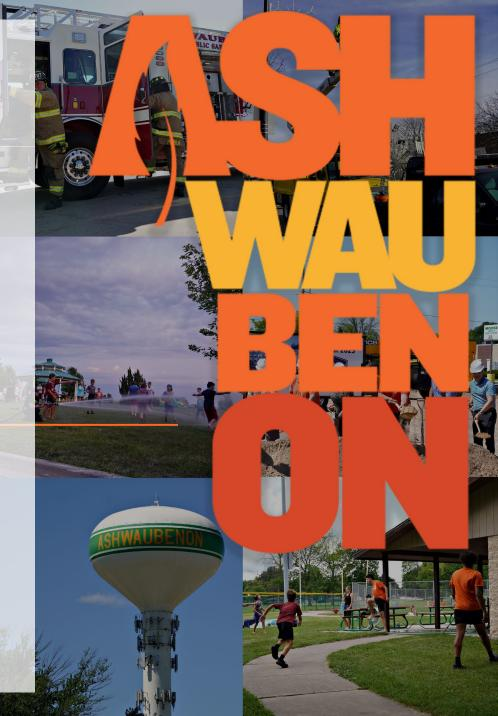
BROWN COUNTY, WISCONSIN CONTRACT # A0017 09-24-00770



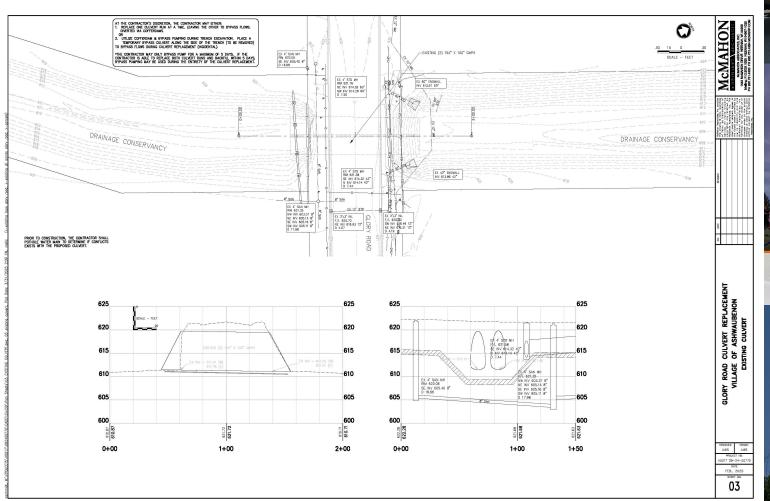
PHOLECT NO.





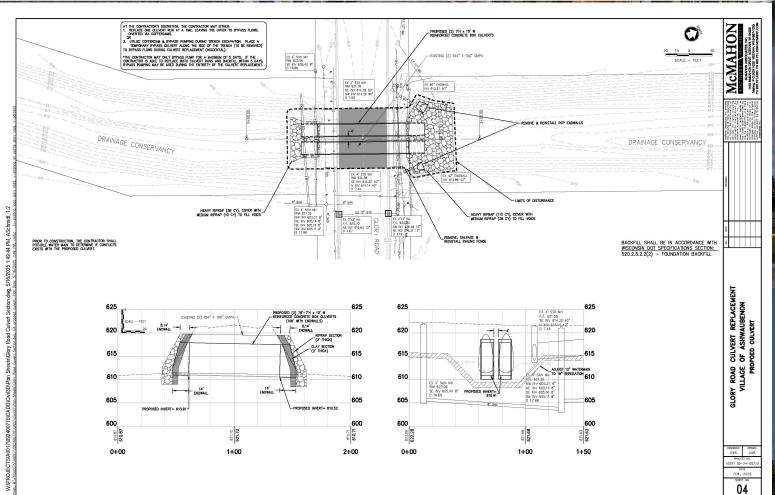


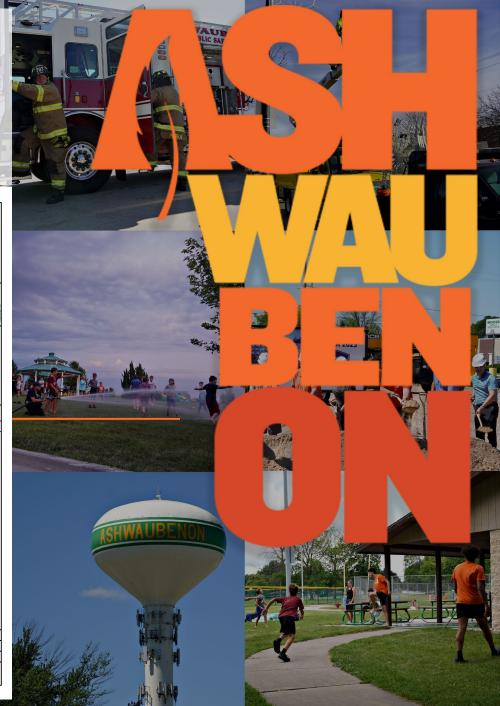
Project Plans – Existing Culvert





Project Plans – Proposed Culvert





Project Schedule

-Contractor Plans to Start August 11
-Hard Closure of Glory Road on August 18
-Currently no work is scheduled for nights or weekends

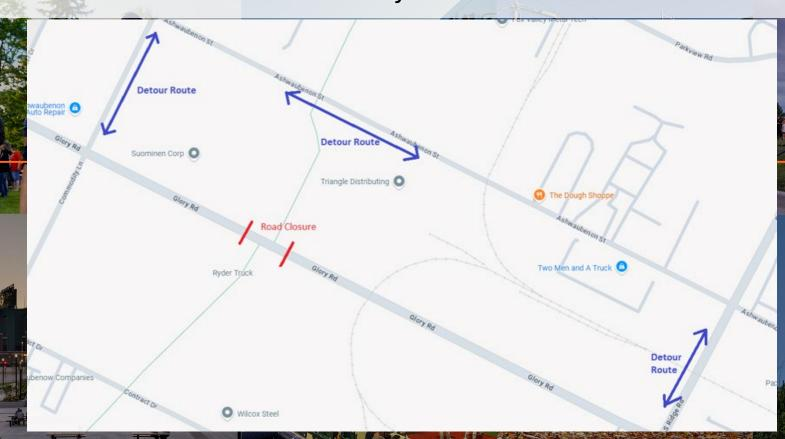
			ME			M	
Village of Ashwaubenon - Glory Rd Culvert							
	11-Aug	18-Aug	25-Aug	2-Sep	8-Sep	15-Sep	22-Sep
Traffic Control	HWANTEN						
Erosion Control							
Clearing & Grubbing		-					
Insertion Valve Install & WM Relay			N m				
Culvert Installation Including Rip Rap							
Re-Install Endwalls							
Roadway Prep							
Curb & Sidewalk							
Trail Restoration							
Grass Restoration							
Barricade Flasher							
Advance							
On-Site							
Martell			- 15				
MCC	建						
Hartford Landscape							





-Temporary Walkway is being reviewed for north side of culvert

-Access to your property will be impacted depending on what side of the culvert your business is on.







Project Communications

-Public Informational Meeting

-Social Media

-Website: www.ashwaubenon.gov

Engineering / Construction ≡

5-Year Paving Plan

2023 Pavement Ratings

Bid Information

Capital Improvement Plan

Current Construction ≡

Babcock Monopole Installation
Babcock Standpipe Removal
Cormier Sidewalk Replacement
Globe Street Lift Station Rehabilitation
Glory Road Culvert Replacement
Kimberly Street Culvert Replacement
Packerland Drive and Grant Street
Roundabout
Rectangular Rapid Flashing Beacon

Traffic Signal Controller and Cabinet

Maps & Apps
Permits / Applications
Property Line Information
TDS Fiber Construction

Replacement

Government / Departments / Engineering / Construction / Current Construction


Current Construction

- · Babcock Monopole Installation
- · Babcock Standpipe Removal
- · Cormier Sidewalk Replacement (Shady to Ridge)
- · Globe Street Lift Station Rehabilitation
- · Glory Road Culvert Replacement (between Commodity and Ridge)
- Kimberly Street Culvert Replacement (between Buffalo and Glen)
- Rectangular Rapid Flashing Beacon on Cormier and Holmgren
- TDS Fiber Construction
- Traffic Signal Controller and Cabinet Replacement
- · 2025 Road Resurfacing

Parks Projects

- · Argonne Park Trail and Board Walk Installation
- · Ashwaubomay River Trail Pathway Extension / Patches
- · New Playground Equipment at Ashwaubomay Lake
- · New Park (on Element Way)







-Stay away from freshly poured concrete this includes pets and children

-Please be sure to coordinate with your employees and delivery drivers

